

819

Liverpool to Prairiewood via Orange Grove Rd (Loop Service)

B

How to use this timetable

This timetable provides a snapshot of service information in 24-hour time (e.g. 5am = 05:00, 5pm = 17:00). Information contained in this timetable is subject to change without notice. Please note that timetables do not include minor stops, additional trips for special events, short term changes, holiday timetable changes, real-time information or any disruption alerts.

For the most up-to-date times, use the Trip Planner or Departures at transportnsw.info

Real-time planning


You can plan your trip with real-time information using the Trip Planner or Departures at transportnsw.info or by downloading travel apps on your smartphone or tablet.

The Trip Planner, Departures and travel apps offer various features:

- favourite your regular trips
- see where your service is on the route
- get estimated pick-up and arrival times
- receive service updates
- find nearby stations, stops, wharves and routes
- check accessibility information.

Find the latest apps at transportnsw.info/apps

Accessible services

All new buses are wheelchair-accessible with low-level floors and space for wheelchairs, prams or strollers. Look for the  symbol in this timetable. Some older buses may not have all the features you need. There will be more accessible services as older buses are replaced.

Who is providing my bus services?

The bus services shown in this timetable are run by Transit Systems NSW.

Fares

In Sydney and surrounding regions, fares are based on:

- the distance you travel from tap on to tap off
- the mode of transport you choose
- whether you're eligible for a concession fare or free travel
- any Opal benefits such as discounts and capped fares that apply.

You can use an Opal card or a contactless payment to pay for your travel.

Opal cards

An Opal card is a smartcard you keep and reuse. Add value before you travel, and tap on and tap off to pay your fares throughout Sydney, the Blue Mountains, the Central Coast, the Hunter and the Illawarra.

Which Opal card is right for you?


Adult – Customers 16 years or older who are not entitled to any concessions and normally pay full fare.

Child/Youth – For customers aged 4-15 (inclusive), or customers 16 years or older who hold a NSW/ACT Senior Secondary Student Concession Card.

Gold Senior/Pensioner – For eligible NSW and interstate seniors, pensioners, war widows/ers and asylum seekers.

Concession – For eligible tertiary students, job seekers, apprentices and trainees.

How to get an Opal card

You can get an Adult or Child/Youth Opal card over the counter at Opal retailers that display the Opal sign . To find your nearest retailer visit transportnsw.info/opal.

If you are eligible to travel with concession fares, you can apply for a Gold Senior/Pensioner or Concession Opal card online. Visit transportnsw.info/opal for more information.

Contactless payments

If you have an American Express, Mastercard, Visa card or linked device, you can use it to pay for all public transport on the Opal network. Just make sure to tap on and tap off at Opal readers at the beginning and end of your trip.

Always separate your cards when you tap on and tap off so your preferred card is charged.

You will receive the same travel benefits of an Adult Opal card when you tap on and tap off consistently with the same credit card, debit card or linked device. This includes daily, weekly and weekend travel caps, and a \$2 transfer discount when you change between metro/train, ferry, bus and light rail services within 60 minutes. Adult Opal fare pricing applies.

Find out more at transportnsw.info/contactless

Explanation of definitions and symbols

 Wheelchair Accessible

819

Liverpool to Prairiewood via Orange Grove Rd (Loop Service)



Valid from: 30 Sept 2024

Creation date: 30 Sept 2024

NOTE: Information is correct on date of download.




Monday to Friday	♿	♿	♿	♿	♿	♿	♿	♿	♿
Liverpool Station	-	06:14	06:44	07:10	07:36	08:38	09:38	10:38	11:38
Westfield Liverpool, Northumberland St, Liverpool	-	06:17	06:47	07:13	07:39	08:42	09:42	10:42	11:42
O'Brien Pde opp Rotary St, Liverpool	-	06:24	06:54	07:20	07:46	-	-	-	-
Canley Vale Rd near Allenby St, Canley Heights	-	06:32	07:02	07:28	07:54	-	-	-	-
Canley Vale Rd opp Bulls Rd, St Johns Park	-	06:37	07:07	07:33	07:59	-	-	-	-
Prairie Vale Rd opp Fairfield Hosp, Prairiewood	-	06:44	07:14	07:40	08:07	-	-	-	-
Prairiewood T-Way, Bossley Park	-	06:48	07:18	07:44	08:11	-	-	-	-
Canley Vale Rd opp Cardinal Stepinac Nursing Home, Wakeley	-	06:53	07:23	07:49	08:16	-	-	-	-
Canley Vale Rd after Bulls Rd, Wakeley	06:26	06:54	07:24	07:50	08:17	-	-	-	-
Canley Vale Rd near Allenby St, Canley Heights	06:29	06:58	07:28	07:54	08:24	-	-	-	-
O'Brien Pde at Rotary St, Liverpool	06:37	07:07	07:37	08:03	08:34	08:48	09:48	10:48	11:48
O'Brien Pde at Marsden Rd, Liverpool	06:39	07:09	07:39	08:05	08:36	08:50	09:50	10:50	11:50
Westfield Liverpool, Elizabeth Dr, Liverpool	06:46	07:17	07:47	08:13	08:44	08:57	09:57	10:57	11:57
Liverpool Station	06:49	07:21	07:51	08:17	08:48	09:02	10:02	11:02	12:02

Monday to Friday	♿	♿	♿	♿	♿	♿	♿	♿	♿
Liverpool Station	12:38	13:38	14:38	-	15:45	16:15	16:45	17:15	17:45
Westfield Liverpool, Northumberland St, Liverpool	12:42	13:42	14:42	-	15:49	16:19	16:49	17:19	17:49
O'Brien Pde opp Rotary St, Liverpool	-	-	-	-	15:59	16:29	16:59	17:29	17:59
Canley Vale Rd near Allenby St, Canley Heights	-	-	-	-	16:07	16:37	17:07	17:37	18:07
Canley Vale Rd opp Bulls Rd, St Johns Park	-	-	-	-	16:11	16:41	17:11	17:41	18:11
Prairie Vale Rd opp Fairfield Hosp, Prairiewood	-	-	-	15:18	16:17	16:47	17:17	17:47	-
Prairiewood T-Way, Bossley Park	-	-	-	15:22	16:21	16:51	17:21	17:51	-
Canley Vale Rd opp Cardinal Stepinac Nursing Home, Wakeley	-	-	-	15:27	16:25	16:55	17:25	17:55	-
Canley Vale Rd after Bulls Rd, Wakeley	-	-	-	15:28	16:25	16:55	17:25	17:55	-
Canley Vale Rd near Allenby St, Canley Heights	-	-	-	15:32	16:29	16:59	17:29	17:59	-
O'Brien Pde at Rotary St, Liverpool	12:48	13:48	14:48	15:44	16:40	17:10	17:40	18:10	-
O'Brien Pde at Marsden Rd, Liverpool	12:50	13:50	14:50	15:46	16:42	17:12	17:42	18:12	-
Westfield Liverpool, Elizabeth Dr, Liverpool	12:57	13:57	14:57	15:52	16:49	17:19	17:49	18:19	-
Liverpool Station	13:02	14:02	15:02	15:57	16:55	17:25	17:55	18:25	-

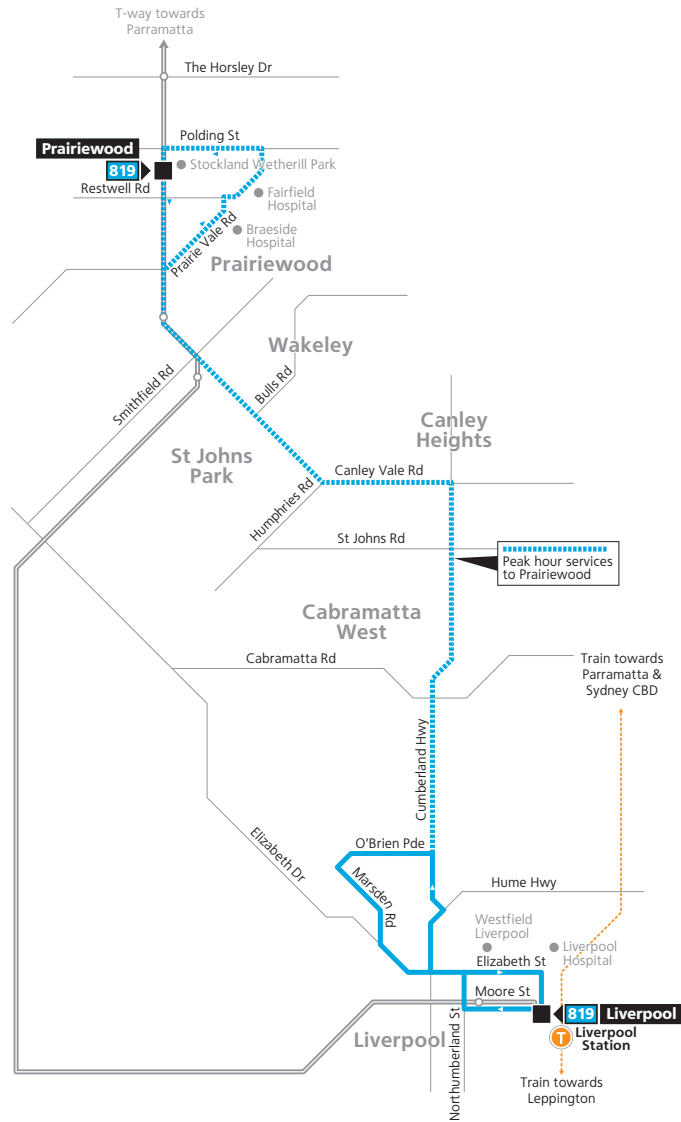

Monday to Friday	♿
Liverpool Station	18:15
Westfield Liverpool, Northumberland St, Liverpool	18:19
O'Brien Pde opp Rotary St, Liverpool	18:29
Canley Vale Rd near Allenby St, Canley Heights	18:37
Canley Vale Rd opp Bulls Rd, St Johns Park	18:41

Saturday	♿	♿	♿	♿	♿	♿	♿	♿	♿
Liverpool Station	08:43	09:43	10:43	11:43	12:43	13:45	14:45	15:45	16:45
Westfield Liverpool, Northumberland St, Liverpool	08:46	09:46	10:46	11:46	12:46	13:48	14:48	15:48	16:48
O'Brien Pde at Rotary St, Liverpool	08:52	09:52	10:52	11:52	12:52	13:54	14:54	15:54	16:54
O'Brien Pde at Marsden Rd, Liverpool	08:54	09:54	10:54	11:54	12:54	13:56	14:56	15:56	16:56
Westfield Liverpool, Elizabeth Dr, Liverpool	09:00	10:00	11:00	12:00	13:00	14:02	15:02	16:02	17:02
Liverpool Station	09:05	10:05	11:05	12:05	13:05	14:07	15:07	16:05	17:05

819**Liverpool to Prairiewood via
Orange Grove Rd (Loop Service)****B****Sunday & Public Holidays**

								
Liverpool Station	09:43	10:43	11:43	12:43	13:45	14:45	15:45	16:45
Westfield Liverpool, Northumberland St, Liverpool	09:46	10:46	11:46	12:46	13:48	14:48	15:48	16:48
O'Brien Pde at Rotary St, Liverpool	09:52	10:52	11:52	12:52	13:54	14:54	15:54	16:54
O'Brien Pde at Marsden Rd, Liverpool	09:54	10:54	11:54	12:54	13:56	14:56	15:56	16:56
Westfield Liverpool, Elizabeth Dr, Liverpool	10:00	11:00	12:00	13:00	14:02	15:02	16:02	17:02
Liverpool Station	10:05	11:05	12:05	13:05	14:07	15:07	16:05	17:05

Route 819



Legend

- Bus route
- 819 Bus route number
- Bus route start/finish
- T Train line/station

Diagrammatic Map
Not to Scale

