

## How to use this timetable

This timetable provides a snapshot of service information in 24-hour time (e.g. 5am = 05:00, 5pm = 17:00). Information contained in this timetable is subject to change without notice. Please note that timetables do not include minor stops, additional trips for special events, short term changes, holiday timetable changes, real-time information or any disruption alerts.

For the most up-to-date times, use the Trip Planner or Departures at [transportnsw.info](https://transportnsw.info)

## Real-time planning


You can plan your trip with real-time information using the Trip Planner or Departures at [transportnsw.info](https://transportnsw.info) or by downloading travel apps on your smartphone or tablet.

The Trip Planner, Departures and travel apps offer various features:

- favourite your regular trips
- see where your service is on the route
- get estimated pick-up and arrival times
- receive service updates
- find nearby stations, stops, wharves and routes
- check accessibility information.

Find the latest apps at [transportnsw.info/apps](https://transportnsw.info/apps)

## Accessible services

All new buses are wheelchair-accessible with low-level floors and space for wheelchairs, prams or strollers. Look for the  symbol in this timetable. Some older buses may not have all the features you need. There will be more accessible services as older buses are replaced.

## Who is providing my bus services?

The bus services shown in this timetable are run by Hunter Valley Buses.

## Fares

In Sydney and surrounding regions, fares are based on:

- the distance you travel from tap on to tap off
- the mode of transport you choose
- whether you're eligible for a concession fare or free travel
- any Opal benefits such as discounts and capped fares that apply.

You can use an Opal card or a contactless payment to pay for your travel.

## Opal cards

An Opal card is a smartcard you keep and reuse. Add value before you travel, and tap on and tap off to pay your fares throughout Sydney, the Blue Mountains, the Central Coast, the Hunter and the Illawarra.

## Which Opal card is right for you?

**Adult** – Customers 16 years or older who are not entitled to any concessions and normally pay full fare.

**Child/Youth** – For customers aged 4-15 (inclusive), or customers 16 years or older who hold a NSW/ACT Senior Secondary Student Concession Card.

**Gold Senior/Pensioner** – For eligible NSW and interstate seniors, pensioners, war widows/ers and asylum seekers.

**Concession** – For eligible tertiary students, job seekers, apprentices and trainees.

## How to get an Opal card

You can get an Adult or Child/Youth Opal card over the counter at Opal retailers that display the Opal sign . To find your nearest retailer visit [transportnsw.info/opal](https://transportnsw.info/opal).

If you are eligible to travel with concession fares, you can apply for a Gold Senior/Pensioner or Concession Opal card online. Visit [transportnsw.info/opal](https://transportnsw.info/opal) for more information.

## Contactless payments


If you have an American Express, Mastercard, Visa card or linked device, you can use it to pay for all public transport on the Opal network. Just make sure to tap on and tap off at Opal readers at the beginning and end of your trip.

Always separate your cards when you tap on and tap off so your preferred card is charged.

You will receive the same travel benefits of an Adult Opal card when you tap on and tap off consistently with the same credit card, debit card or linked device. This includes daily, weekly and weekend travel caps, and a \$2 transfer discount when you change between metro/train, ferry, bus and light rail services within 60 minutes. Adult Opal fare pricing applies.

Find out more at [transportnsw.info/contactless](https://transportnsw.info/contactless)

## Explanation of definitions and symbols

	Wheelchair Accessible
<b>B</b>	On School Days only bus extends to Toronto HS
<b>A</b>	On School Days only bus extends to Toronto PS
<b>C</b>	Diverts via Ridge, Wangi direct to Toronto Victory Pde

274

# Toronto to Coal Point (Loop Service)

B

Valid from: 22 July 2024

Creation date: 25 Aug 2024

NOTE: Information is correct on date of download.

## Monday to Friday

	♿	♿	♿	♿	♿	♿	♿	♿	♿
Old Toronto Station, Victory Pde, Toronto	06:45	07:45	08:22	09:10	11:01	13:15	15:00	15:35	16:15
Exeter St after Excelsior Pde, Carey Bay	—	07:50	—	09:15	—	—	15:05	—	16:20
Coal Point Rd at Skye Point Rd, Coal Point	—	07:54	—	09:19	—	—	15:09	—	16:24
Coal Point Public School, Coal Point Rd, Coal Point	—	07:56	—	09:21	—	—	15:10	—	16:26
Kilaben Rd at Toronto Rd, Kilaben Bay	—	08:00	—	09:25	—	—	C15:16	—	16:30
Kilaben Rd at Jarrett St, Kilaben Bay	06:55	—	08:32	—	11:11	13:25	—	15:45	—
Coal Point Rd at Skye Point Rd, Coal Point	07:01	—	08:38	—	11:17	13:31	—	15:51	—
Excelsior Pde at Exeter St, Carey Bay	07:06	—	08:43	—	11:22	13:36	—	15:56	—
The Boulevard at Pemell St, Toronto	07:11	B08:09	A08:48	09:34	11:27	13:41	—	16:01	16:39
Old Toronto Station, Victory Pde, Toronto	07:15	—	—	09:38	11:31	—	15:24	—	16:43
Toronto Public School, Bay St, Toronto	—	—	08:56	—	—	—	—	—	—
Toronto High School, Field Ave, Toronto	—	08:17	—	—	—	—	—	—	—

## Monday to Friday

	♿	♿	♿
Old Toronto Station, Victory Pde, Toronto	16:47	17:20	18:40
Exeter St after Excelsior Pde, Carey Bay	16:52	17:25	18:45
Coal Point Rd at Skye Point Rd, Coal Point	16:56	17:29	18:49
Coal Point Public School, Coal Point Rd, Coal Point	16:58	17:31	18:51
Kilaben Rd at Toronto Rd, Kilaben Bay	17:02	17:35	18:55
The Boulevard at Pemell St, Toronto	17:11	17:44	19:04
Old Toronto Station, Victory Pde, Toronto	17:15	—	—

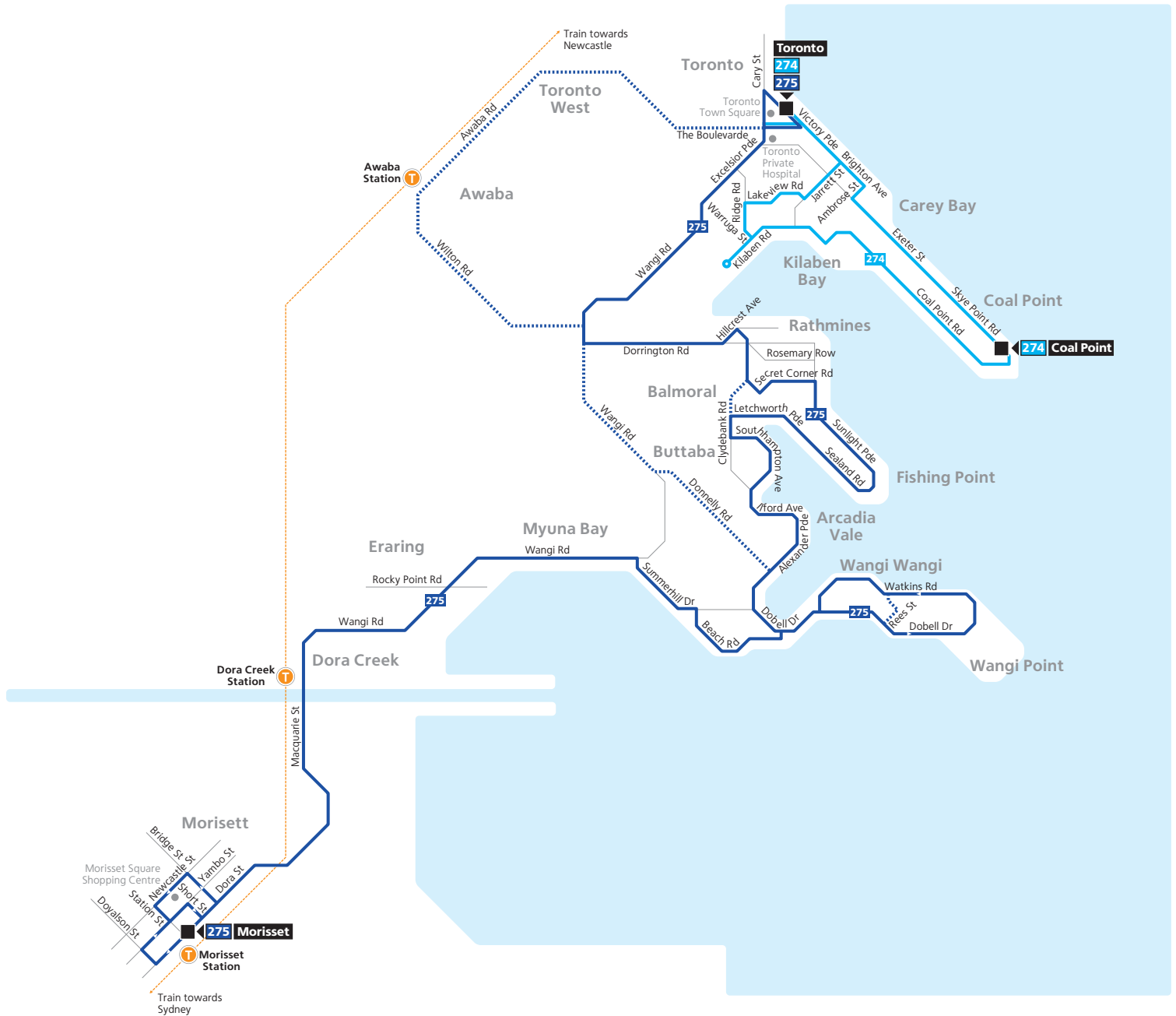

## Saturday

	♿	♿	♿	♿	♿	♿
Old Toronto Station, Victory Pde, Toronto	08:22	09:18	11:08	13:11	14:44	17:05
Exeter St after Excelsior Pde, Carey Bay	—	09:23	—	13:16	14:49	17:10
Coal Point Rd at Skye Point Rd, Coal Point	—	09:27	—	13:20	14:53	17:14
Coal Point Public School, Coal Point Rd, Coal Point	—	09:29	—	13:22	14:55	17:16
Kilaben Rd at Toronto Rd, Kilaben Bay	—	09:33	—	13:26	14:59	17:20
Kilaben Rd at Jarrett St, Kilaben Bay	08:32	—	11:18	—	—	—
Coal Point Rd at Skye Point Rd, Coal Point	08:38	—	11:24	—	—	—
Excelsior Pde at Exeter St, Carey Bay	08:43	—	11:29	—	—	—
The Boulevard at Pemell St, Toronto	08:48	09:42	11:34	13:35	15:08	17:29
Old Toronto Station, Victory Pde, Toronto	08:52	09:46	11:38	13:39	15:12	17:33

## Sunday & Public Holidays

	♿	♿
Old Toronto Station, Victory Pde, Toronto	09:14	16:45
Exeter St after Excelsior Pde, Carey Bay	09:19	16:50
Coal Point Rd at Skye Point Rd, Coal Point	09:23	16:54
Coal Point Public School, Coal Point Rd, Coal Point	09:25	16:56
Kilaben Rd at Toronto Rd, Kilaben Bay	09:29	17:00
The Boulevard at Pemell St, Toronto	09:38	17:09
Old Toronto Station, Victory Pde, Toronto	—	17:13
Sunderland St at High St, Toronto	09:45	—

# Routes 274, 275



## Legend

- Bus route
- Bus route number
- Bus route start/finish
- Train line/station

Diagrammatic Map  
Not to Scale